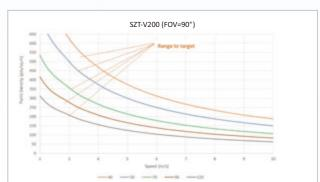
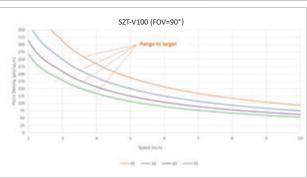
## **Specification**

LIDAR SYSTEM	CTT \ /4 00	CTT \ (0.00
Model	SZT-V100	SZT-V200
Laser Channels	16 channels	32 channels
Laser Measurement Range	100 m	200 m
Field of View (Vertical)	+15.0° to -15.0° (30°)	+15.0° to -25.0° (40°
Angle Resolution	2.0° 0.33°	
Field of View (Horizontal)	360°	
Angular Resolution (Horizontal/Azimuth)	0.1° to 0.4°	
Max. Means Rate (Single Return Mode)	~300,000 points/s	~600,000 points/s
Max. Means Rate (Dual Return Mode)	~600,000 points/s	~1200,000 points/s
Accuracy	Relative Accuracy: 5 cm; Absolute Accuracy: 10 cr	
Recommended scanning height AGL	10-80 m	10-120 m
Net Weight	1.5 kg (w/o camera)	1.6 kg (w/o camera)
Dimensions	116.5*112*123 mm	132*112*123 mm
Input Voltage	11-18 V DC	
Power Consumption	20 W	22 W
Data Storage	256 0	GB SSD
Part I: Laser Scanner		
Туре	Velodyne VLP-16	Velodyne VLP-32C
Wavelength	903 nm	
Laser Product Classification	Class 1 Eye-safe-per IEC 60825-1:2007 & 2014	
Range Accuracy	up to ±3 cm (typical)	
Rotation Rate	5 Hz ~ 20 Hz	
Environment Protection	IP67	
Temperature	operating: -10°C~60°C; storage: -40°C~80°C	
Part II: POS System		
Туре	Inertial Labs INS-D-OEM	
Gyroscopes Bias in-run Stability	1 deg/hr (RMS, Allan Variance)	
Gyroscopes Measurement Range	±450 deg/sec	
Accelerometers Measurement Range	±8 g	
Post Processing Roll/Pitch Accuracy	0.006 deg RMS	
Post Processing Heading Accuracy	0.03 deg RMS	
Post Processing Position H/V Accuracy	0.005/0.01 meters, RMS	
Post Processing Velocity H/V Accuracy	0.02/0.01 meters/sec, RMS	
Data Sampling Rate	IMU: 200 Hz, GNSS positions: 5 Hz	
Part III: Imaging Sensor		
UAV-based: DSLR camera Sony ILCE-a6000,	24.3 MP. RGB	

## Point density by flight speed and altitude







SZT-V200



SOUTH SURVEYING & MAPPING TECHNOLOGY CO., LTD.

Add: South Geo-information Industrial Park, No.39 Si Cheng Rd, Guangzhou, China Tel: +86-20-23380888 Fax: +86-20-23380800 E-mail: mail@southsurvey.com export@southsurvey.com http://www.southinstrument.com





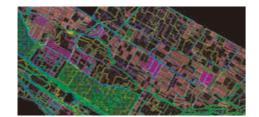
# Several days or just a single day? LiDAR chooses for you!

point density		estimated coverage	
flight altitude	(SZT-V100 / SZT-V200)	per flight (SZT-V100 / SZT-V200)	per day (SZT-V100 / SZT-V200)
40m	165~231 / 276~546 pts/sq.m	0.13 / 0.372 sq.km	1.3 / 3.72 sq.km
55m	120~168 / 198~396 pts/sq.m	0.20 / 0.512 sq.km	2.0 / 5.12 sq.km
70m	94~132 / 156~312 pts/sq.m	0.35 / 0.651 sq.km	3.5 / 6.51 sq.km
90m	- / 121~242 pts/sq.m	- / 0.837 sq.km	- / 8.37 sq.km
120m	- / 91~182 pts/sq.m	- / 1.116 sq.km	- / 11.16 sq.km

Note: the data shown above is based on flat terrain conditions for job reference only, and the estimated coverage per day is computed with 6m/s flight speed, horizontal FOV 80° and 10 flights in total. Complex terrain of elevated areas or vegetated zones might reduce the work efficiency somehow. With the same laser emitting power, the point density varies greatly from reflective distance and reflective ratio of the target, moving speed of the carrier and air permeability. Theoretically, higher point density is possible with customized flight plans while bigger coverage figures are expectable with increased flight numbers.


		roadway to scan per day (for both models)		
	scanning speed	1-3 lanes	4-6 lanes	
	18 km/h	108 km	54 km	
/UD-	36 km/h	216 km	108 km	
	54 km/h	324 km	162 km	

**Note:** the line spacing figures were computed by driving speeds and mileage efficiency was generated from 6-hour effective mobile scanning accordingly. The ground base station is recommended to shift to the next location ahead when the radio datalink radius exceeds 25 km. In case of roads with dense traffic conditions or with green belts/isolation guardrails in the middle of 2-way, it's required to conduct multiple drives for filling the data gaps due to earlier occlusions.



#### **Topographic Survey Jobs**


- highly efficient aerial data capture for topographic or cadastral survey
- excellent elevation accuracy control within centimeter level
- ideal for highly vegetated areas due to canopy penetrations
- ready for aerial lasergrammetry in places hard to reach or hard to track GPS signals



#### **Traffic Network Development**

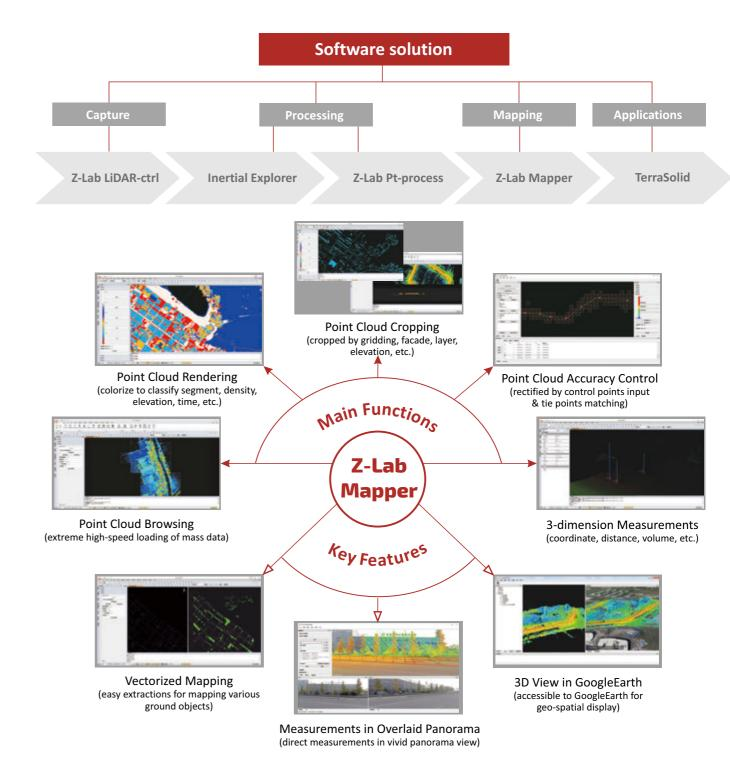
- highly efficient terrestrial data capture by linear mobile laser scanning
- designed for topographic survey of road/railway system development or expansion
- system development or expansion


   tailored to asset inventory survey of road/railway system against maintenance and evaluation
- an ideal alternative of total station or RTK survey due to a variety of satisfactory outputs



### Forestry Investigation & Planning


- highly efficient aerial data capture for topographic survey in jungles or forests
- to obtain abundant indicative information such as tree height, stem diameter, canopy shape, etc. in short time
- ideal for species identification, deforestation planning & investigation





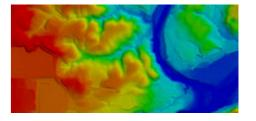
## Applications in Power Transmission Industry

- fast and contactless 3D data capture of power lines and ground surface attachments
- to provide visualized and analytical management for existing power lines network
- to identify defects on transmission lines through geo-referenced point cloud
- ideal for digital transfer of survey, design and engineering accomplishments



### **Disaster Monitoring & Emergency Response**

- laser scanning is unaffected by light conditions while airborne mode won't suffer from traffic chaos
- to obtain topographic data and terrain features in disaster areas for realtime analysis
- quick reference for disaster relief and post-disaster reconstruction arrangements



#### **Irrigation System Development**

- to conduct topographic survey with data capture of vegetations and ground objects
- to obtain high-precision digital terrain model and orthophoto map for irrigation works planning
- ideal for location optimization, engineering control, landslide monitoring, flow direction analysis, etc.