

6



SLAM

_	A 4	D					1 /	. B.	
6.1	01		0	b	O.	tS	I A	٩N	VI.
\cup . $ $	\cup	\Box	\sim		\cup	しし	L/	٦I.	VΙ

6.01 RobotSLAM Lite

6.03 Comparison

6.05 RobotSLAM Palm

6.05 RobotSLAM Engine

6.07 Application

RobotSLAM Handheld 3D Laser Scanner

- Backpack 3-in-1 magic on board
- Inbuilt GNSS for direct geo-referencing
- Multiple platform suites to meet diverse needs
- Intuitive LED screen, independent to APP control in use
- 2 storage modes and 2 download methods available







ready to work in indoor, outdoor and underground environments



USV-based

to scan shoreside and integrate with underwater topography



Backpack

easy to carry and well fits long-time working indoors and outdoors



SUV-based

mounted onto a car for entry-level automobile mapping



Al Robot Dog

wireless remote scanning of potentially hazardous zones



UAV-based

aerial perspective to scan building top which handheld mode cannot











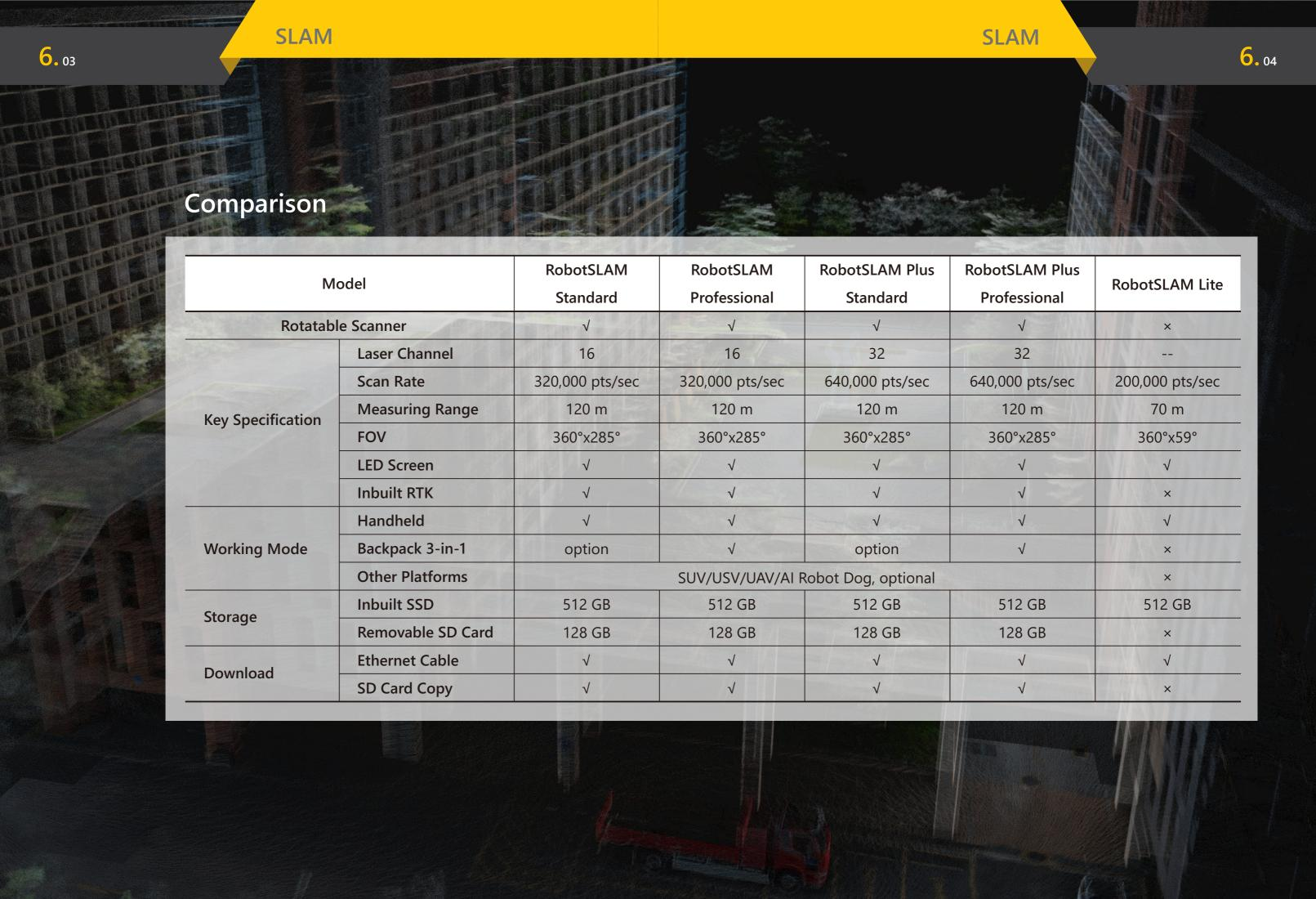
- 1.3 kg only, more portable in use
- Cable free operation with battery-built-in grip handle
- Fixed scanner acquisition, suited to indoor confined spaces
- LED on board for intuitive fieldwork control
- Live point cloud comes with APP RobotSLAM Palm











RobotSLAM Palm Smartphone APP

- Fieldwork setting and control
- Live cloud and realtime trajectory display
- Task timer and device status display
- Device license update

6.05

- Multi-task registration
- Coordinate system transformation
- Enable RTK for adjustment
- Loop closure review and processing replay
- Accuracy verification and control report







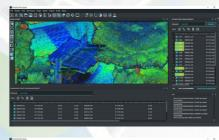


6.06

RobotSLAM Engine Post-process Software

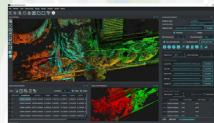















Applications

Topography & Mapping


Smart City











BIM Data Capture





Civil Engineering




RobotSLAM in handheld mode, China



6.08

Mining





Digital Twin

